### Bellevue Parks & Community Services Department




Natural Resource Management Division – Feb 13, 2018

### Natural Resource Management From Old Growth to Greenways









## Open Space System Plan 1980's

- Change in public attitude toward quality of life (loss of natural areas, air pollution, water quality)
- 88% to 91% of survey participants indicated open space, greenways, and trails as most important.
- Bellevue's sensitive areas ordinance was adopted.
- 1988 and 1989 bond issues passed focusing on open space acquisition.

### <u>Mission</u>

To promote stewardship of Bellevue's natural and cultural resources and provide maintenance and management for Natural Resource Division managed lands

Bellevue's natural resources must be managed with the same diligence and as any other City resource

### **Natural Resource Lands**

- 2,000 acres of open space lands
- 97 miles of property line
- 90 miles of trails
- 214 acres of arterial landscapes
- 10,000+ street trees
- 4 visitor centers
- 46 acres of agricultural lands
- 86 community garden plots

### **Natural Resource Division**

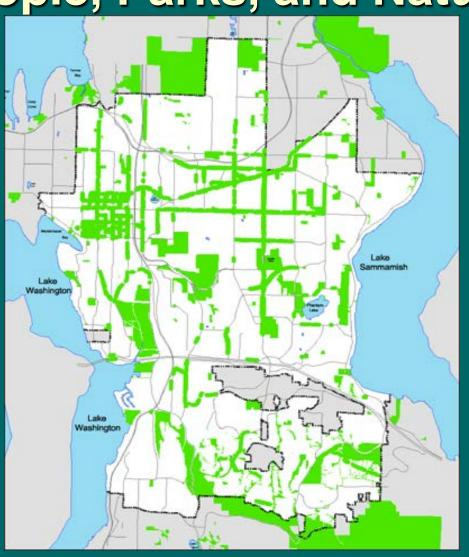
### **Staffing**

21 FTEs, 12 LTEs, 3 variable, 20+ seasonal

#### **Program Areas**

- Forest Management
- Street Tree and Arterial Landscape
- Greenways and Trails
- Nature Parks & Visitor Centers
- Volunteer Program
- Water Conservation & Irrigation


## Connecting People, Parks, and Nature



### **Forest Management**

#### **Program Goals & Objectives**





- Public Safety
- Forest Health
- Fish & Wildlife Habitat
- Recreation & Education
- Buffer Land Uses
- Protect Water Quality

### Forest Management Inventory & Statistics

- 1,951 acres of forested open space, riparian corridors, wetlands and NGPA's
- 97 miles of shared property boundary adjacent to 2,664 private parcels
- Environmental Benefits (I-Tree Analysis):
  - Tree Canopy Cover = 74.3%
  - Pollution Removal = 136 tons/year (\$961,000)
  - Carbon Storage = 72,900 tons (\$1.34 million)
  - Carbon Sequestration = 2,400 tons/year (\$44,000/year)

## Forest Management Program Service Delivery & Stewardship

- Customer Service
- Boundary Inspections
- Tree Risk Management & Inventory
- Forest Enhancement
- Maintenance
- Outreach













### Forest Management Tam O'Shanter Forest Enhancement



- 2014-2017 (3 phases)
- 2.65 acres restored
- 444 trees planted
- 960 shrubs planted
- 160 volunteers
- 400 volunteer hours







### Forest Management

#### **Program Accomplishments**

(2016-2018)

- 305 customer contacts
- 15.16 acres of degraded forests restored
- 4,761 trees planted
- 8,266 shrubs planted
- 150 illegal dumping/ encroachments cleared



## Street Tree and Arterial Landscape Program

- 10,000 + trees and 214 acres of formal landscape – Parks and Transportation
  - Information and Outreach
    - Bellevue's Street Trees
    - Trees of Bellevue
    - Guide to Planting Trees in Bellevue, WA
    - Preferred Tree List
    - Internal city subject area resource

# Streetscape & Arterial Landscapes Design

- Comprehensive Plan
- Bellevue Parks & Open System Plan
- Enhance ROW & Urban Boulevards



## STREET TREES & ARTERIAL LANDSCAPES Resource Base

- Maintain 11% of formal City ROW landscaping
- Transportation CIP
- Developer Installed Frontage Improvements



### STREET TREES & ARTERIAL LANDSCAPES Program Activities

#### **Landscape and Tree Maintenance**

- Contracted landscape maintenance
- Pruning
- Watering
- Site enhancement & renovation
- Tree replacements
- Subject area resource



### STREET TREES & ARTERIAL LANDSCAPES Program Activities

### Transportation CIP Project Coordination

- Design & Plan Review
- Construction Inspection
- Standards & Specification Development
- On-site consultation



### STREET TREES & ARTERIAL LANDSCAPES Program Activities

#### **Utility Coordination**

- Review power and telecommunication franchise tree trimming
- Construction impacts to landscapes & irrigation



## **Greenways and Trails Program Program Goals**

- Provide recreation opportunities for walkers, bicyclists, joggers and birdwatchers.
- Provide system connectivity and accessibility to Parks, Open Spaces and surrounding neighborhoods through a network of 90 miles of trails



## Greenways and Trails Program Stewardship

- Customer Service
- Trail Maintenance
- Trail Design and Construction
- Trail inventory, Wayfinding and Mapping
- Working with Volunteers through outreach (Arbor Day, Stewardship Saturdays and Eco-Fridays)





## Greenways and Trails Program Lake to Lake Trail & Greenway

The Lake to Lake Trail and Greenway is the backbone to over 60 miles of multi- use trails connecting Lake Washington to Lake Sammamish.

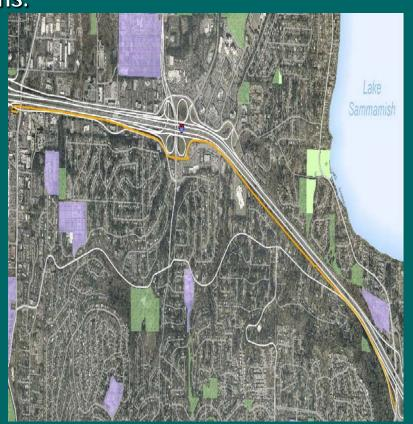
- The Trail and Greenway provides access to the City's pristine Park & Open Space System.
- It captures the very essence of Bellevue's vision of a "City in a Park"
- Provides interconnectability, accessibility and recreational opportunities to the citizens of Bellevue



## Greenways and Trails Program Mountains to Sound Greenway

A regional Trail system that stretches from the Puget Sound to the Cascade Mountains.

- Enters Bellevue at Enatai Park crosses Mercer Slough and currently ends at Factoria.
- Eastgate Gap Project (3.6 mi missing link from Factoria to Lakemont Blvd)
- Chris Masek in Transportation is part of the team to develop this link .



## Greenways and Trails Program South of I-90 Greenway System

Coal Creek
Natural Area
Primrose Loop
120 ft. bridge
construction





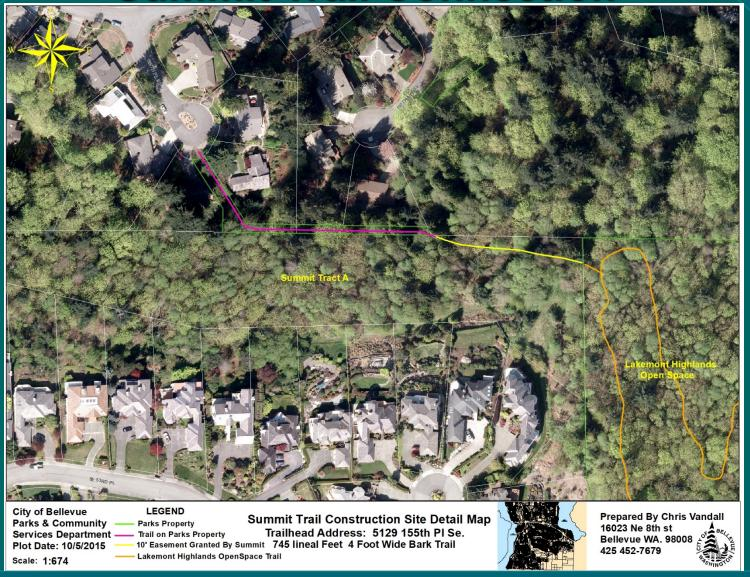
High lead system used to get materials to bridge site 350 ft. below



## Greenways and Trails Program Summit Trail Connection Project

- Worked with Horizon Crest HOA, Summit HOA and Parks Property & Acquisition Manager on the acquisition of a trail easement through Summit Tract A for a public trail connection.
- New trail will provide a connection from the Horizon Crest neighborhood to Lakemont Highlands Open Space trail and South of I-90 Greenway trail system.
- Trail will be constructed in Summer 2018 and will be built by our Well-Kept program staff with technical guidance provided by our in-house trails staff.

#### **Summit Trail Connection**



#### **Nature Parks & Visitor Centers**

### Instilling Community Stewardship Through Citizen Education and Involvement

- Environmental Education and Interpretation Program
- Volunteer Program
- Community Farms and Garden Program
- Summer Ranger Program
- Well KEPT Program

#### **Nature Parks & Visitor Centers**

**Environmental Education and Interpretation** 

- MSEEC, LCVC, LHGB Ranger Station
  - 42,532 total visits
- Environmental Programs
  - Family Discovery and Adult Enrichment Series
  - PSC, EHC, Master Gardeners
  - 738 programs delivered
  - 26,236 total participants



- Interpretive Signs and Kiosks
  - 85 signs and Kiosks

## Nature Parks & Visitor Centers Volunteer Program

- Stewardship Saturdays
- Eco-Fridays
- Arbor Day Event
- Park Stewards
- Master Naturalists
- Partnerships
  - 1,734 volunteers
  - 13,708 hours
  - \$411,792 savings



## Nature Parks & Visitor Centers Community Farms and Gardens Program

- Mercer Slough and Larsen Lake Blueberry Farms
- LHGB Ag Land
- Seasonal Produce Stands
- P-Patch Program
- Master Gardener Demonstration Garden



## Nature Parks & Visitor Centers Park Ranger Program

- 6 Seasonal Summer Patrol Rangers
- Memorial Day Labor Day
- 7 days/week; 8am 12pm
  - 3,731 parks patrols
  - 1,019 assistance contacts
  - 125,299 good will contacts



## Nature Parks & Visitor Centers Well- KEPT Program



- 20 Seasonal Youth Employment Positions
- Job Skills and Career Development Training
- Environmental Focus
  - completed park improvement projects at 15 park sites
  - removed 2.5 acres of noxious vegetation from natural areas
  - installed 918' of new trail
  - resurfaced 9,760' of existing trail

## Water Conservation & Irrigation

- 79 developed parks sites
- 52 streetscape sites
- 225 irrigation controllers
- 2,250 separate zones
- Central control (Maxicom)
- ET based watering
- Annual backflow testing
- Plan & design review



### **Natural Resource Division**

## Thank You