Neighborhood Park Development Newport Hills SE 60th St.

PARKS & COMMUNITY SERVICES BOARD MEETING
September 10, 2019



Outline

- Project Overview & Site Location
- Park History & Timeline
- Early Outreach & Vision Planning
- 2019 Outreach & Responses
- Plan Alternatives
 - Feedback on Alternatives
 - Park size comparisons
- Next Steps
- Board Feedback

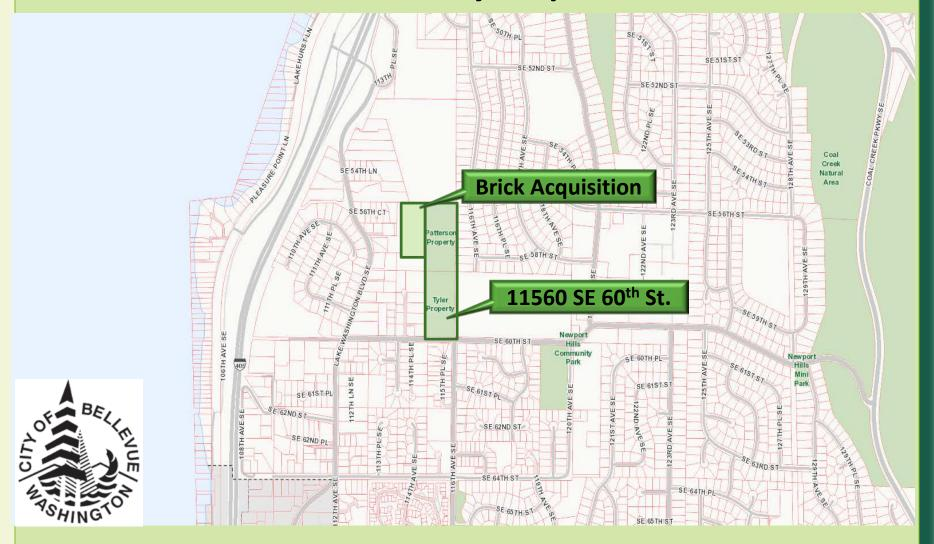


Newport Hills Subarea Park Locations



- Newcastle Beach Park
- Newport Hills Park
- Newport Hills Mini-Park (no amenities)
 - ---- Meeting Flyer Mailing Area

Newport Hills Neighborhood Vicinity Map







Project Timeline

- **2010** City acquires Tyler Property
 - Old foundation removed and maintenance begins
- 2011/12 NHCC leads 'Vision Plan' outreach effort (City assists)
 - Alternate vision plans developed
 - **2015 NHCC approves Vision Plan**
 - City acquires Patterson property
 - 2018 Council approves funds for park development
 - 2019 City initiates park planning efforts
 - City acquires Brick property

NHCC Outreach Summary 2011

On-line survey: 93 total

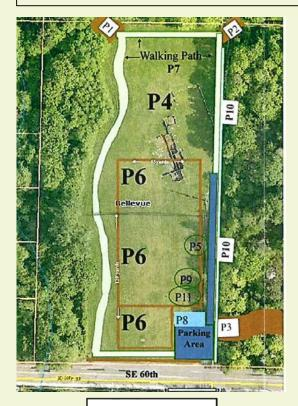
Use or Idea	Responses
Dog Park	22
Skate Park	9
Children's Play Area	8
Walking/running path	7
Picnic Area	7
Other Improvements	4 or fewer for each idea

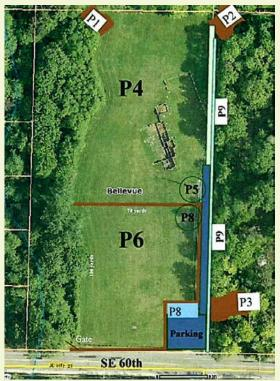
Intercept Survey - NHCC 4th of July Picnic: 76 total

Use or Idea	<u>Responses</u>
Dog Park	14
Young kids' playground	13
Skateboard park	7
P-Patch	6
Older kids' playground	5
Tennis courts	5
Other Improvements	4 or fewer for each idea

2011-2015 'Vision Planning'

NHCC Prepared Options







Option 2

Option 1

- P1-3: Pathway/trail connection
- P4: General park area elevated with tables & chairs
- P5: Light on pole
- Fenced OLA P6:

P7/P10: Perimeter path

P8: **Expanded parking**

P9: Water fountain

P11: Info kiosk

Approved Vision Plan

2019 Outreach and Feedback

May 21 & July 23 Meetings

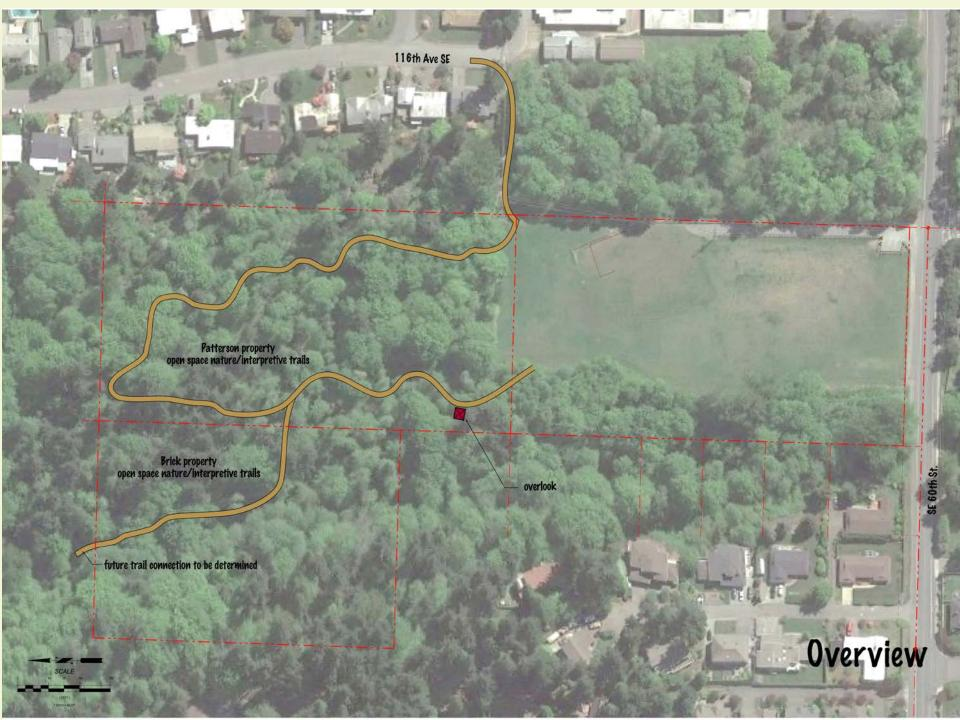
- 3,189 flyers mailed to Neighborhood residents
- Advertised on Parks & NHCC Websites, NextDoor, Gov alerts
- 75 attended the 5/21 meeting; 55 responses received
- 50 attendance at 7/23 meeting 146 responses received

Summary of comments received from May 21st meeting

- 55 written comments received
- Most comments wanted full or partial off-leash
- Consistent with earlier outreach
- Multiple common area amenities requested

Elements Common to all Alternatives

- Fenced OLA 1.6-1.75 Acres
- Common park area 1.35-1.5 acres
- Community shelter- gathering area
- Open Lawn Area
- Trail additions and connections w/ ravine overlook
- Parking Improvements
- Frontage Improvements including crosswalk
- Sani-can w/ enclosure

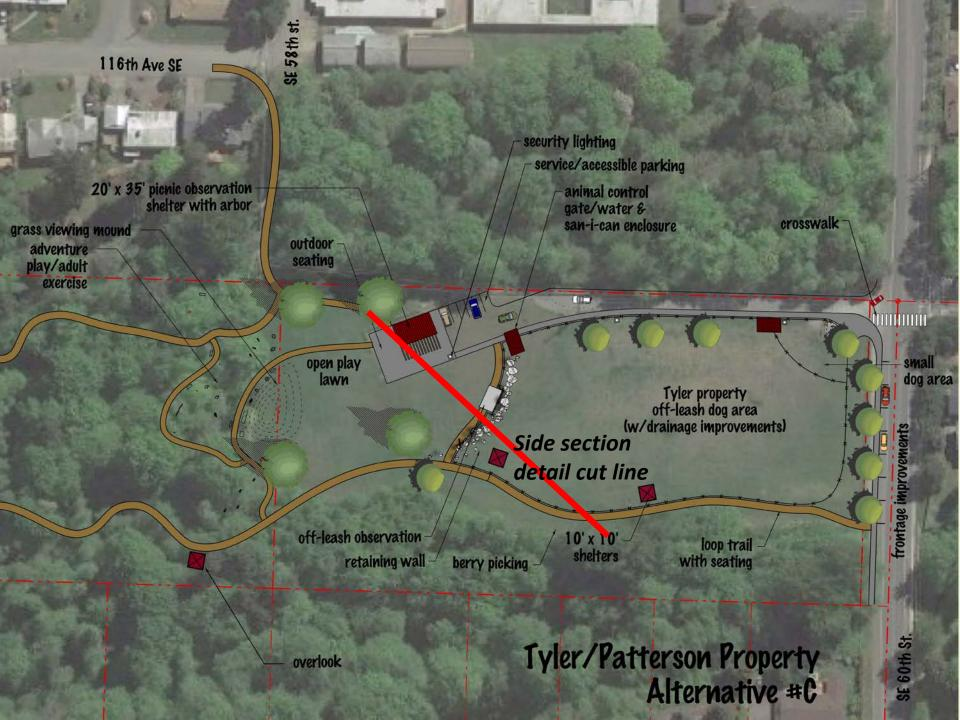




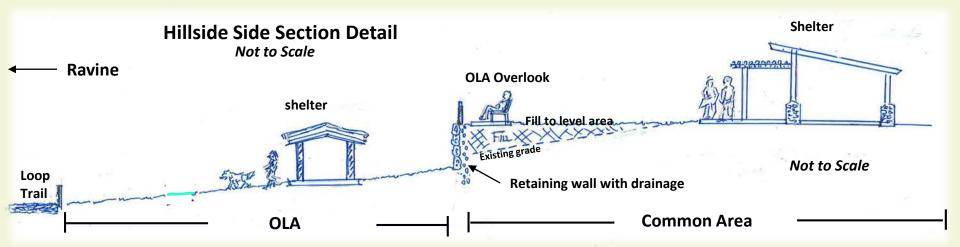








Side Section Detail- Alternative C- Overlook



Overlook feature

- Creates additional more level common area
- Improves drainage in OLA
- Excess material could create hillside berm
- Creates more defined sense of space between two areas

Responses & On-line Survey Results

144 Total Responses

- 19 comments cards
- 9 emails
- 116 on-line survey responses

Alternative Results:

• Alternative A: 13 (10%)

• Alternative B: 35 (27%)

Alternative C: 62 (48%)

• Combination: 18 (14%)

Neither Alternative: 1 (< 1%)

Skipped question/comment 15

PARK AMENITIES (on-line survey)

General Use Area

- Loop Trail 84%
- Open Lawn Area 74%
- Picnic Table and Benches 74%
- Community Shelter/Gathering Area 70%
- Off-leash Overlook 55%
- Grassy Hillside 53%
- Children's Play Area 42%
- Grills 27%
- Berry Picking 22%
- Adult Exercise Equipment 22%

Off-Leash Area

- Dog Wash Station 75%
- Air Lock entries 72%
- Shelter(s) 63%
- Small/Timid Dog Area 48%
- Agility Equipment 36%
- Information Kiosk 26%
- Open lawn only (no amenities) 19%

Robinswood Park Off Leash Areas Size Comparison





- 9,595 licensed dogs in Bellevue (KC records 12/31/18)
- Park Board endorsed a 2009 OLA study that recommended 4 OLA's be distributed geographically in Bellevue (downtown, central Bellevue, east Bellevue and south of I-90)

Evergreen Park


Norwood Village Park





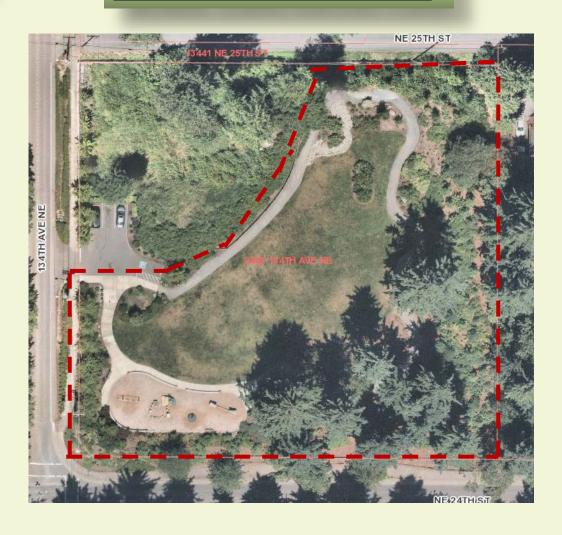
- Evergreen Park @1.33-acres with a children's playground, court games area, restroom, pathways and off-street parking;
- Norwood Village Park @ 1.6-acres with 2 tennis courts, 2 basketball courts, children's playground and open lawn area.

Ashwood Park



 Ashwood Park @ 1.8-acres. Open lawn area only-excludes Parking lot

Bridle Trails Corner Park



Bridle Trails Corner Park @ 1.37-acres, with a children's playground, small parking lot, loop pathway and open lawn area. Area excludes the wetland and steep slopes.

Additional Size Comparisons

- Killarney Glen @ 2.2-acres with two tennis courts, children's playground and pathways. Area excludes wooded natural area is 8.2-acres.
- Synthetic Turf Soccer Field Newport Hills (1.6-Ac) and Wilburton Hill (2.0-Ac with perimeter track).

Next Steps / Project Timeline

- Park Board study session 9/10
- 3rd public meeting (Sept. 24) present preferred plan
- Park Board meeting (Nov.) preferred plan/recommendation
- City Council meeting (Nov/Dec) Present preferred park plan
- Design & permitting (Fall thru spring 2020)
- Public bid (Late Spring 2020)
- Construction (complete in 2020)



BOARD FEEDBACK

