

WILBURTON - GRAND CONNECTION

June 8th, 2017

CITY OF BELLEVUE TRANSPORTATION COMMISSION PROJECT UPDATE

OVERVIEW

Wilburton Commercial Area

- Planning Process
- Emerging Vision
- Where We Are
- •Next Steps

Grand Connection

- Draft Framework Report
- I-405 Crossing Alternatives

WILBURTON COMMERCIAL AREA

WHY WILBURTON, WHY NOW?

- •East Link Light Rail
- Eastside Rail Corridor
- Grand Connection

Context

- BelRed / Spring District
- Global Innovation Exchange
- REI
- Downtown





Grand Connection

AND THE REPORT OF THE REPORT O

Wilburton Commercial Area Study Boundary

iast Link .ight Rail

> Eastside Rail Corridor motorized Trail and Transit Corrido

Wilburton - Grand Connection Conceptual Route and Study Area

BELLEVUE TRANSPORTATION COMMISSION - JUNE 8TH, 2017

COUNCIL PRINCIPLES

- 1. Ensure Wilburton capitalizes on its special opportunities
- 2. Unique niche
- 3. Strong urban identity
- 4. Integrated TOD planning
- 5. Community benefit
- 6. Affordable housing
- 7. Impact mitigation (transition to other neighborhoods)
- 8. Economic vitality
- 9. Timing with completion of major projects (2023)
- 10. Complement not compete with Downtown

PLANNING PROCESS

- •15 member Committee
 - First Thursday of every month
 - Expected completion in January of 2018
- •Topics include land use, transportation, urban design, character, implementation strategies
- Develop three alternatives
- •Environmental Impact Statement Process
- •CAC → Comprehensive Plan Amendments → Land Use Code Amendments

WHAT WE'VE HEARD (CAC + PUBLIC)

•Not Downtown

- •Community oriented businesses
- •Missing middle housing
- Incubator and tech startup space
- •Parks and open space
- Transit & trail oriented development





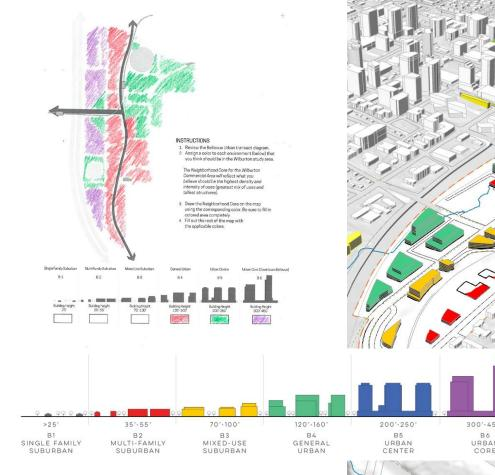


Diverse





DENSITY AND HEIGHT

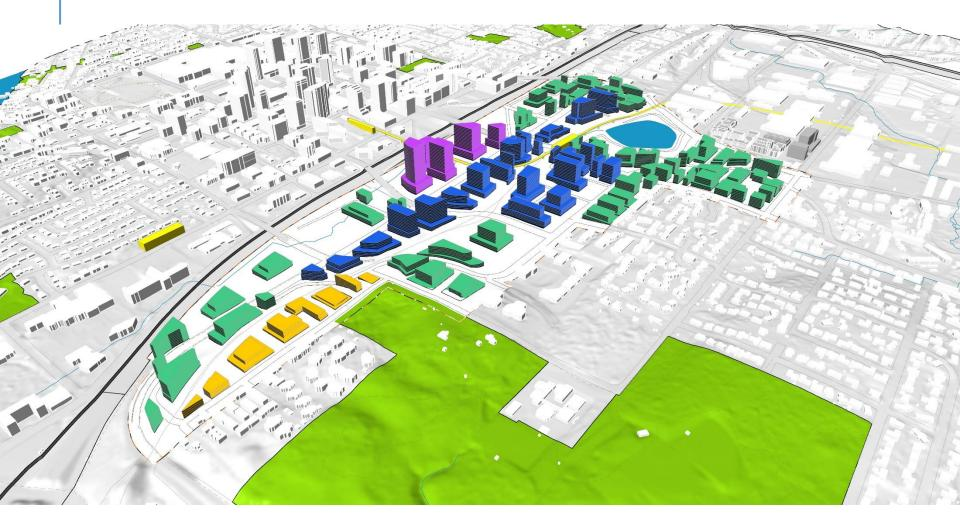




DENSITY AND HEIGHT



DENSITY AND HEIGHT



TRANSPORTATION

•What role will light rail, Grand Connection, and Eastside Rail Corridor play in creating a multi-modal hub?

What are the big transportation moves?

- Already significant improvements
- Little flexibility to add new major roads
- NE 6th Street Extension
- Eastside Rail Corridor Crossings
- Character of 116th Avenue NE
- Permeability through the blocks
 - Eastside Rail Corridor
 - Fluid movement through the study area







BELLEVUE TRANSPORTATION COMMISSION - JUNE 8TH, 2017

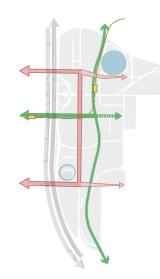
TRANSPORTATION

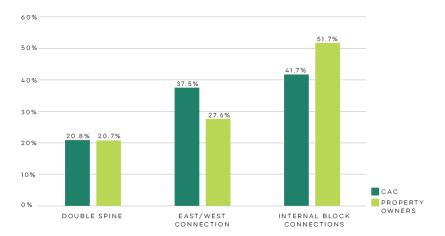
- •NE 6th Street Extension
- Eastside Rail Corridor Crossings
- Character of 116th Avenue NE
- Block permeability

OPTION A: DOUBLE SPINE









OPTION C: INTERNAL BLOCK CONNECTIONS



TRANSPORTATION

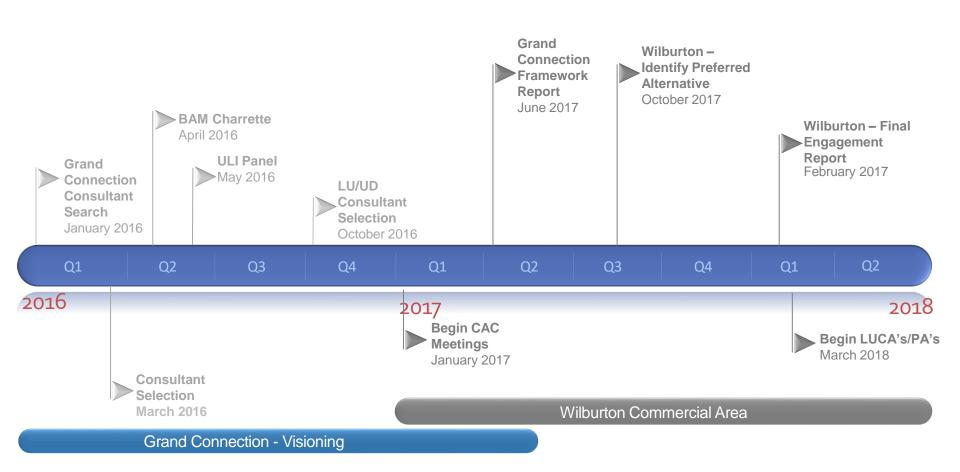


Image Source: CollinsWoermann Architects & KG Investments

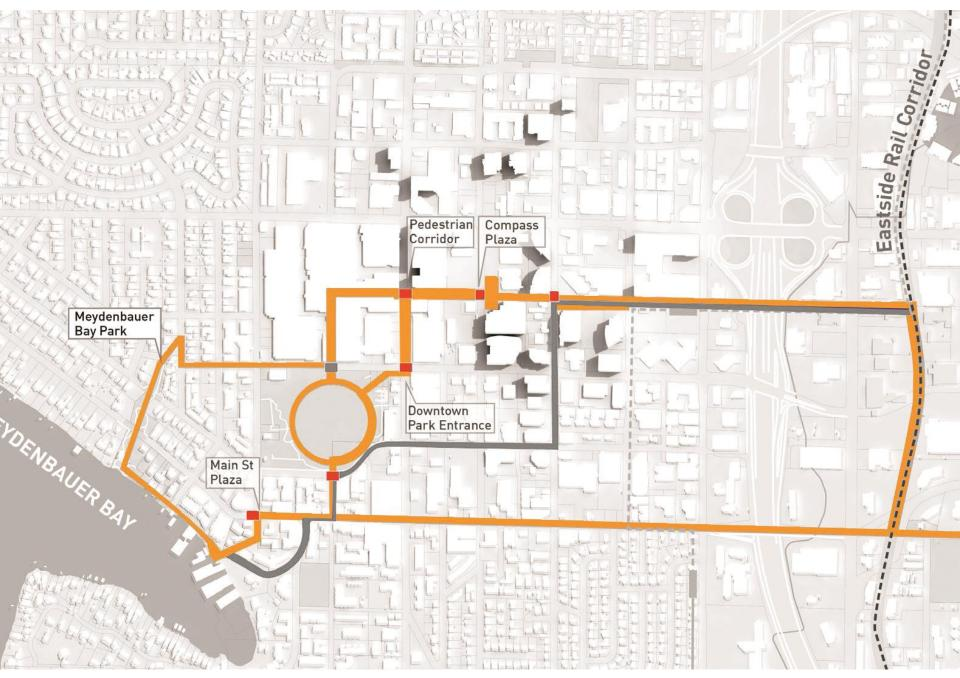
NEXT STEPS

- •Draft EIS September
- Refine Alternatives
- Select Alternatives
- •Urban Design / Open Space
- Implementation
 - Key to bridging that divide between aspirational and pragmatic
 - Permitted uses?
 - FAR Incentive System?
 - Character
 - Design





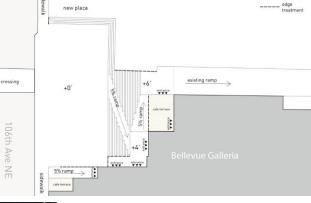
GRAND CONNECTION



WHERE WE HAVE BEEN

•Early Visioning and Public Engagement – Sequence One











Online Open House Available



Grand Connection in the News

BELLEVUE TRANSPORTATION COMMISSION - JUNE 8TH, 2017

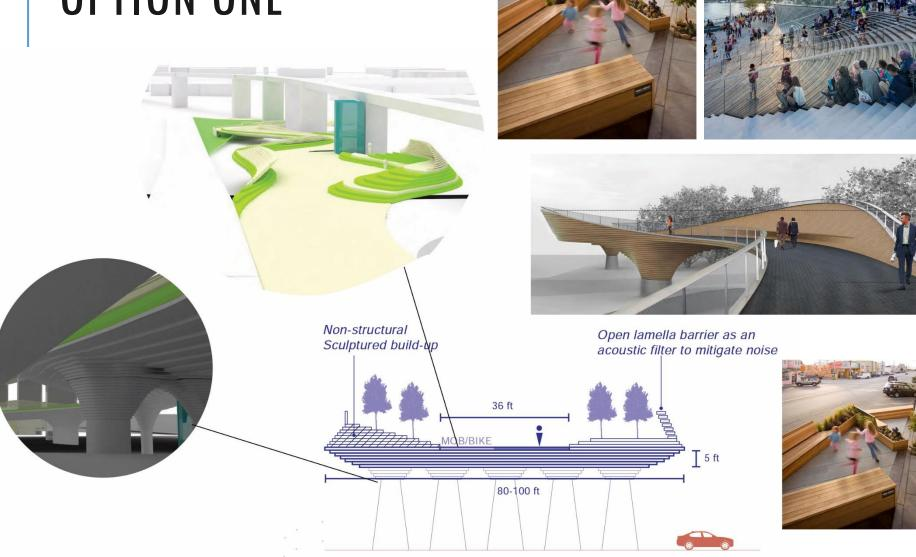
 Puget Sound Business Journal -Seattle, Bellevue also considering for anal of huilding o list park over the

WHERE WE HAVE BEEN

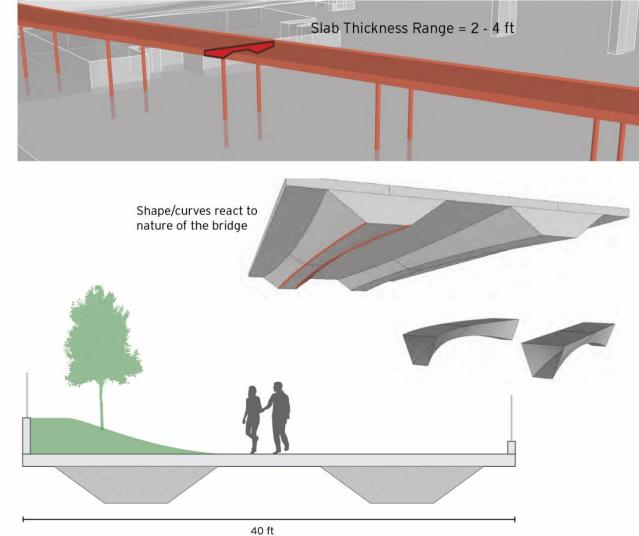
•Design Refinment – Sequence One



OPTION ONE



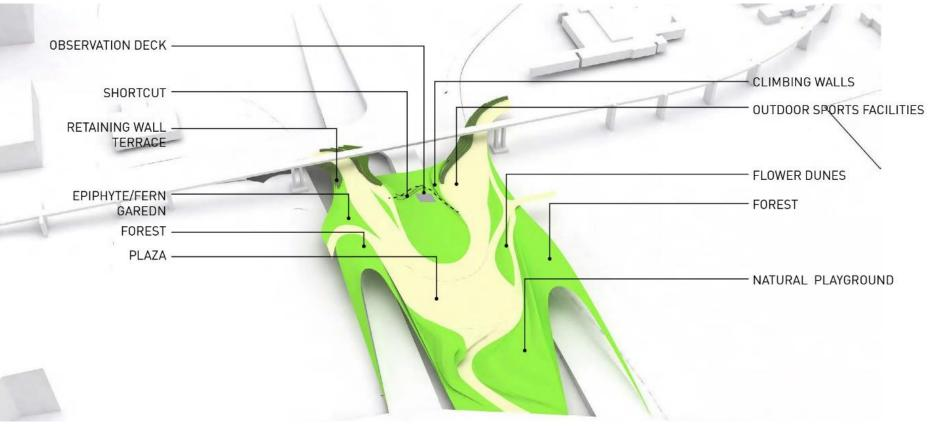
OPTION TWO



OPTION THREE








DRAFT FRAMEWORK REPORT

- •Release June 20th
- Recommendations
- Interstate 405 Crossing Alternatives
- •Document open to the public Summer of 2017
- Interstate 405 Crossing Alternatives evaluated as part of Wilburton EIS



BRADLEY CALVERT COMMUNITY DEVELOPMENT PROGRAM MANAGER <u>BCALVERT@BELLEVUEWA.GOV</u> 425.452.6930

QUESTIONS?